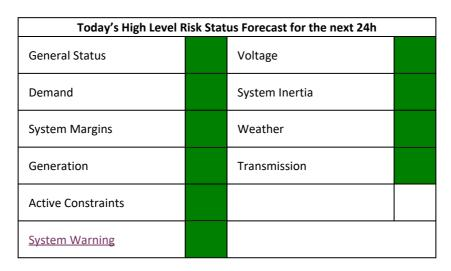
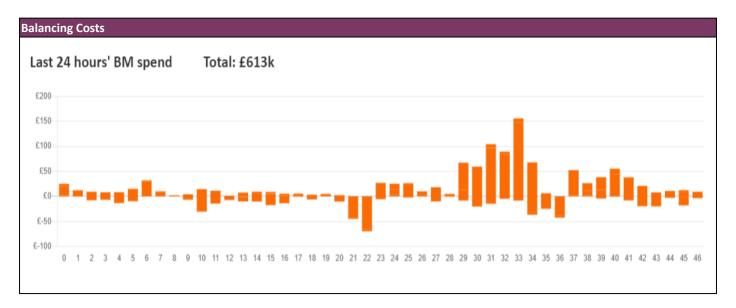




NESO National Electricity Transmission System Status Report Wednesday 22 January 2025



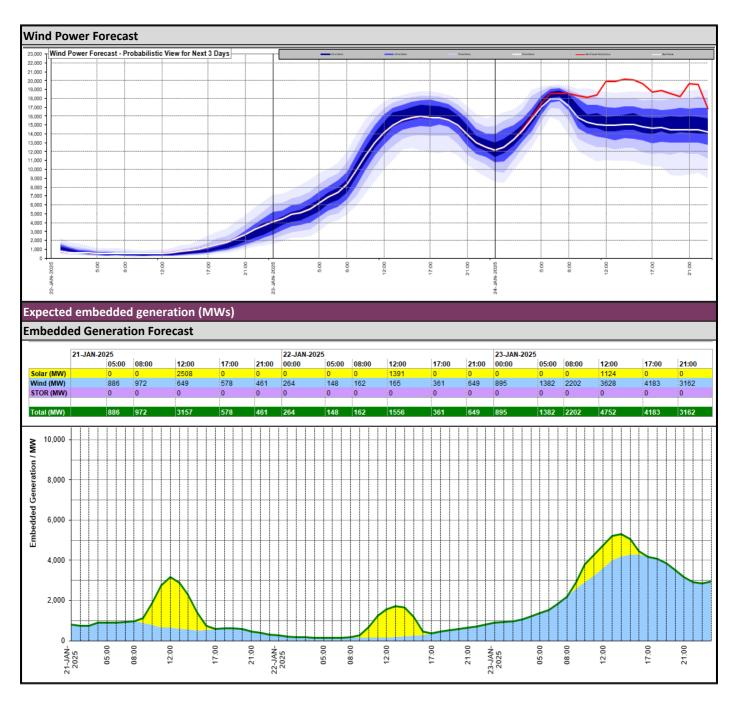
Today's Minimum De-Rated Margin	3031 MW (SP 36)	
Current BMU Largest Loss Risk	Generation	1500 MW
	Demand	560 MW



Yesterday's Market Summary	
Cash Out Price (Max)	£265.00 /MWh (SP 28)
Cash Out Price (Min)	£88.07 /MWh (SP 4, 5, 6, 7)
Peak Demand Yesterday	43,246 MW
Minimum Demand	25,247 MW

Interconnector Net Transfer Capacity (MWs)				
Today	Import	Export	Remarks	
Netherlands (BritNed)	0	0	Unplanned Outage	
France (IFA)	1000	1000	Partially available	
Belgium (Nemo)	1000	1000	Fully Available	
Ireland (EWIC)	500	500	Fully Available	
France (ElecLink)	0	0	Outage	
Northern Ireland (MOYLE)	450	450	Fully Available	
Norway (NSL)	1400	1400	Fully Available	
France (IFA2)	1000	1000	Fully Available	
Viking Link	700	700	Partially Available	
Ireland (GreenLink)	0	0	Not yet commissioned	





Weather	Source	Commentary
Latest forecast (Summary) SEPA Nature Resort	Met Office SEPA Natural Resources	Today: Morning fog patches across northern England and Northern Ireland, lifting with a mix of sunshine and scattered coastal showers. Rather cloudy and mostly dry elsewhere but outbreaks of rain and drizzle across the southeast of England. Feeling rather cold. Tonight:
	<u>Wales</u>	Rain in the southeast clearing. Otherwise, coastal showers continuing in places. Patchy fog and frost, most likely in the east. Colder than previous nights with more widespread frost further north.
General Weather Concerns e.g. wind, rain, snow, flooding, GB Weather Warnings	Met Office Weather Warnings SEPA Natural Resources Wales	UK Weather Warnings Yellow warning of fog Areas affected: East Midlands North East England North West England Northern Ireland SW Scotland, Lothian Borders Wales West Midlands Yorkshire & Humber ACTIVE Started at: 00:00 GMT on Wed 22 January Ends: 11:00 GMT on Wed 22 January Fog patches may cause some travel disruption
		Yellow warning of wind Areas affected: Central, Tayside & Fife East Midlands Grampian Highlands & Eilean



Weather	Source	Commentary
		Siar London & South East England North West England Orkney & Shetland South West England Strathclyde Wales West Midlands Yorkshire & Humber
		Starts: 00:00 GMT on Fri 24 January
		Ends: 23:59 GMT on Fri 24 January
		Storm Éowyn is expected to bring very strong winds and some disruption on Friday
		Yellow warning of wind
		Areas affected: Central, Tayside & Fife East Midlands Highlands & Eilean Siar North East England North West England Northern Ireland SW Scotland, Lothian Borders Strathclyde Wales Yorkshire & Humber
		Starts: 00:00 GMT on Fri 24 January
		Ends: 23:59 GMT on Fri 24 January
		Storm Éowyn is expected to bring very strong winds and widespread disruption on Friday
		Yellow warning of wind
		Areas affected: Central, Tayside & Fife Grampian Highlands & Eilean Siar North East England North West England Orkney & Shetland SW Scotland, Lothian Borders Strathclyde
		Starts: 00:00 GMT on Sat 25 January
		Ends: 15:00 GMT on Sat 25 January
		Storm Éowyn will continue to bring strong winds into Saturday, with some disruption possible
		Flood Warnings
		0 flood warnings and 14 flood alerts issued for England.
		0 flood warnings and 0 flood alerts issued for Scotland.
		0 flood warnings and 0 flood alerts issued for Wales.

 $Contains\ public\ sector\ information\ licensed\ under\ the\ Open\ Government\ Licence\ v1.0$

Further Information	
BM Reports	https://www.elexon.co.uk/data/kinnect-insights-solution/
System Balancing Reports	https://www.neso.energy/industry-information/industry-data-and-reports/system-balancing-reports
Forecast Volumes and Costs	https://www.neso.energy/industry-information/industry-data-and-reports/forecast-volumes- and-costs